AfricanGaz

Gazetteer Application Presented at the 25th Session of UNGEGN

> Presented by : Yoseph Mekasha Software Engineer, UNECA

AfricanGaz

Is a name given to the tool being developed by UNECA/GiSS to collect geographical names (Toponyms)

The name can be contested

Why AfricanGaz ?

- Provide African countries a free tool
- Nationally approved(Correct) names
- Makeup African SDI->UNGEGN Geographical Names DB

Background

- Ethiopian mapping authority was using an MS XL form for collecting geographic names.
- Came to UNECA-Geoinfo for a better solution
- web based intranet solution
- Ethiopia is still using.



Thursday, 16-Aug-2007; 15:08 EthioGaz server: 172.22.23.226 You are at: ceproxy.uneca.un.org

> Authenticated as: guest Permissions role: guest Current users: 3

HOME | DATA | MAP VIEWER | REPORTS/GRAPHS | ABOUT

Welcome to EthioGaz, the Ethiopian Mapping Authority's National Gazaetteer database maintenance application.

EthioGaz has been developed and tested to conform to IE 5.5+, since this is EMA's deployed and supported web browser. To use **EthioGaz** you must have Macromedia's Flash Player installed (v.7+).





Thursday, 16-Aug-2007; 14:08 EthioGaz server: 172.22.23.226 You are at: 157.150.128.66

> Authenticated as: guest Permissions role: guest Current users: 2

HOME | DATA | MAP VIEWER | REPORTS/GRAPHS | ABOUT

Point Details	Coordinates Metadata	
FeatureID 🐐	this will be assigned automatically when committed to the database	
FeatureName 🐐		
FeatureType 🖇	Area name	•
AdminRegion	Area name	
	Cemetery	=
Notes	Church	
	Clinic	
	Court house	
Save	Cancel	



Thursday, 16-Aug-2007; 15:08 EthioGaz server: 172.22.23.226 You are at: ceproxy.uneca.un.org

> Authenticated as: guest Permissions role: guest Current users: 3

HOME | DATA | MAP VIEWER | REPORTS/GRAPHS | ABOUT

Point Details	Coordinates	Metadata			
Latitude					
	* 9 °	·	"	9 °N	
Longitude					
	* 39 °	·	"	39 °E	
Valid Coordinat	es: This locatio	n is valid within Ethi	iopia		
Coordinates in G	rid: 0939C3				
Save	Cancel				



Thursday, 16-Aug-2007; 15:08 EthioGaz server: 172.22.23.226 You are at: ceproxy.uneca.un.org

> Authenticated as: guest Permissions role: guest Current users: 3

HOME | DATA | MAP VIEWER | REPORTS/GRAPHS | ABOUT

Point Details	Coordinates	Metadata	
Data	Entered On this	will be assigned automatically when committed to the datab	ase
Data	Entered By this	will be assigned automatically when committed to the datab	ase
	UUID this	will be assigned automatically when committed to the datab	ase
Page Processing	Time (ms) n/a	this is a new record	
	SQL no	SQL SELECT this is a new record	
Save	Cancel]	



HOME | DATA | MAP VIEWER | RI

Charts

- Features by Type
- Features by Administrative Region

Reports

PDF Report Generator

By Feature Type(s) By Administrative Region(s)

By Grid

By Date Entered

By Validity

By Substring Search

Substring to search for (e.g., 'baba' will find 'Addis Ababa')

By Extent Limits

Exclude Admin Region from Report?

Use Conventional Report Format?

PDF Report



Thursday, 16-Aug-2007; 15:08 EthioGaz server: 172.22.23.226 You are at: ceproxy.uneca.un.org

Authenticated as: guest Permissions role: guest Current users: 3

HOME | DATA | MAP VIEWER | REPORTS/GRAPHS | ABOUT

Charts

- Features by Type
- Features by Administrative Region

Reports

PDF Report Generator				Ĥ
By Feature Type(s)				
🗌 Area name	Cemetery	Church	Clinic	
🗌 Court house	Factory	Forest	Higher education	
🗌 Hill	🗹 Hospital	Island	🔄 Lake	
🗌 Market place	Marsh/swamp	Mosque	Mountain	
🗌 Mountain range	📃 National park	Not Verified	Others n.e.c.	
🗌 Plain	Plantation	Police station	Pond	
Populated place	Post office	Power station	Reservoir	
📃 Ridge	River	School		
By Administrative Reg	jion(s)			
By Grid				
By Date Entered				
By Validity				
By Substring Search				

UNGEGN's Interest

On the 24 th session a presentation was made by UNECA representative on EthioGaz and its features

Background - Contd.

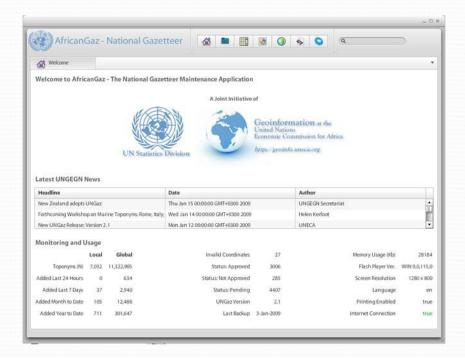
suggestion was made to develop a tool that can serve any country in need of such a tool.

ECA/Geoinfo took the assignment

New AfricanGaz Application

Designed around three core nonfunctional requirements (Ideas)

Increase usability and availability



AfricanGaz Application

- 1. Open source
- 2. Platform Independence
- 3. Architectural Interoperability

Open source

- No proprietor tools employed
 Development: Adobe Flex AIR/ActionScript 3.0
 RDBMS: SQLite
- **GPL** : no payment of any sort
- Member states can extend it to cater for their special need

Note:

Responsible body to form user community and coordinate initiatives (UNECA with UNGEGN/UNSD) can take this responsibility

Platform Independence

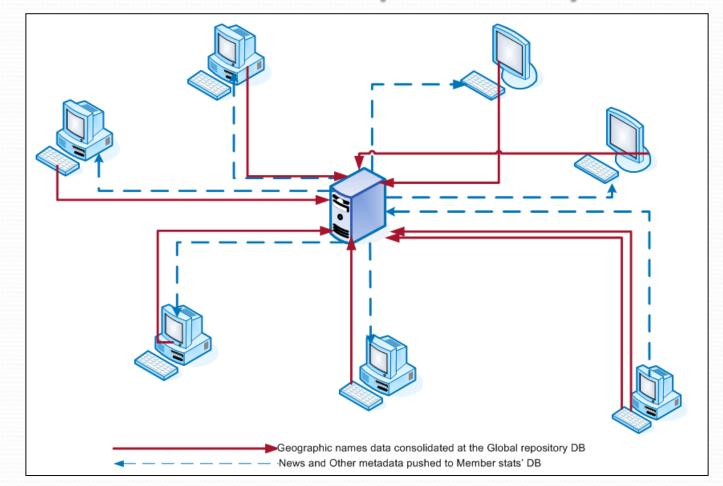
- Runs on all known platforms
- AIR applications built with Flex use the high-performance, cross-operating system virtual machine from Adobe Flash[®] Player 9 software

Use proven, open technologies such as Tamarin, WebKit, and SQLite.

Architectural Compatibility

- With African SDI names database
- News Items , Application Settings ->Member States
- Geographical Name records (Feature Data) -> Global DB.

Architectural Compatibility Cond.



Demonstration

Welcome page

New Zearanto adops of Nds2Init Jain 19 000000 GMT +0300 2009Orde Corr SecretariatForthcoming Workshop on Marine Toponyms: Rome, ItalyWed Jan 14 00:00:00 GMT +0300 2009Helen KerfootNew UNGaz Release: Version 2.1Mon Jan 12 00:00:00 GMT +0300 2009UNECAMonitoring and UsageInvalid Coordinates27Memory Usage (Kb)2818Toponyms (N)7,03211,322,905Status: Approved3006Flash Player Ver.WIN 9,0,115Added Last 24 Hours0634Status: Not Approved285Screen Resolution1280 x 80Added Last 7 Days372,940Status: Pending4407LanguageeAdded Month to Date10512,488UNGaz Version2.1Printing Enabledtrue								_ □	
Mediane A Joint Initiative of Joint Initiative of United Nations Dete Commission for Africa. Letest UNGEGN News Date Author Mediane Joint Initiative of United Nations Letest UNGEGN News Letest UNGEGN News Mediane Author Mediane Author Mediane Mediane New Zealand adopts UNGaz Thu Jan 15 00.00.00 GMT+0300 2009 UNGEGN Secretariat Mediane Toponyms: Rome, Italy: Mediane 100.00.00 GMT+0300 2009 UNECA Mediane Coordinates 27 Memory Usage (kb) 2818 Toponyms (N) 7,032 11,322,905 Status: Not Approved 3006 Flash Player Ver. WIN 9,0,115 Added Last 24 Hours 0 Global Invalid Coordinates 27 Memory Usage (kb) 2818 Added Last 24 Hours 0 <th c<="" th=""><th>African(</th><th>Gaz -</th><th>National Gazet</th><th>teer</th><th>Ø</th><th>s S Q</th><th></th><th></th></th>	<th>African(</th> <th>Gaz -</th> <th>National Gazet</th> <th>teer</th> <th>Ø</th> <th>s S Q</th> <th></th> <th></th>	African(Gaz -	National Gazet	teer	Ø	s S Q		
A Joint Initiative of A Joint Initiative of Celspan="2">Celspan="2"Cels	Welcome							*	
Image: Constraint of the constraint	Welcome to Afric	anGaz	- The National Gazet	tteer Maintenance Application					
Image: Constraint of the constraint					of				
Image: Process of the second secon			UN Statistics	Division	United Nation Economic Con	s nmission for Africa			
Korthcoming Workshop on Narine Toponyms: Rome, Italian Wed Jan 14 00:00:00 GMT+0300 2009 Helen Kerfoot New UNGaz Release: Vario Non Jan 12 00:00:00 GMT+0300 2009 UNECA INECA		Vews		Date		Author			
New UNGaz Release: Version 2.1 Mon Jan 12 00:00:00 GMT+0300 2009 UNECA Monitoring and Usage Local Global Invalid Coordinates 27 Memory Usage (Kb) 2818 Toponyms (N) 7,032 11,322,905 Status: Approved 3006 Flash Player Ver. WIN 9,0115 Added Last 24 Hours 0 634 Status: Not Approved 285 Screen Resolution 1280 x 80 Added Last 7 Days 37 2,940 Status: Pending 4407 Language er Added Month to Date 105 12,488 UNGaz Version 2.1 Printing Enabled true	New Zealand adopts	UNGaz		Thu Jan 15 00:00:00 GMT+0300 2009		UNGEGN Secretariat		<u>.</u>	
Monitoring and Usage Local Global Invalid Coordinates 27 Memory Usage (Kb) 2818 Toponyms (N) 7,032 11,322,905 Status: Approved 3006 Flash Player Ver. WIN 9,0,115 Added Last 24 Hours 0 634 Status: Not Approved 285 Screen Resolution 1280 x 80 Added Last 7 Days 37 2,940 Status: Pending 4407 Language e Added Month to Date 105 12,488 UNGaz Version 2.1 Printing Enabled true	Forthcoming Worksho	p on Ma	rine Toponyms: Rome, Italy;	Wed Jan 14 00:00:00 GMT+0300 2009		Helen Kerfoot			
LocalGlobalInvalid Coordinates27Memory Usage (Kb)2818Toponyms (N)7,03211,322,905Status: Approved3006Flash Player Ver.WIN 9,0,115Added Last 24 Hours0634Status: Not Approved285Screen Resolution1280 x 80Added Last 7 Days372,940Status: Pending4407LanguageeAdded Month to Date10512,488UNGaz Version2.1Printing Enabledtrue	New UNGaz Release:	Version 2	2.1	Mon Jan 12 00:00:00 GMT+0300 2009		UNECA		•	
Toponyms (N)7,03211,322,905Status: Approved3006Flash Player Ver.WIN 9,0,115Added Last 24 Hours0634Status: Not Approved285Screen Resolution1280 x 80Added Last 7 Days372,940Status: Pending4407LanguageeAdded Month to Date10512,488UNGaz Version2.1Printing Enabledtrue	Monitoring and U	Jsage							
Added Last 24 Hours0634Status: Not Approved285Screen Resolution1280 x 80Added Last 7 Days372,940Status: Pending4407LanguageeAdded Month to Date10512,488UNGaz Version2.1Printing Enabledtrue		Local	Global	Invalid Coordinates	27		Memory Usage (Kb)	28184	
Added Last 7 Days 37 2,940 Status: Pending 4407 Language e Added Month to Date 105 12,488 UNGaz Version 2.1 Printing Enabled true	Toponyms (N)	7,032	11,322,905	Status: Approved	3006		Flash Player Ver.	WIN 9,0,115,0	
Added Month to Date 105 12,488 UNGaz Version 2.1 Printing Enabled tru	Added Last 24 Hours	0	634	Status: Not Approved	285		Screen Resolution	1280 x 800	
	Added Last 7 Days	37	2,940	Status: Pending	4407		Language	en	
Added Year to Date 711 301,647 Last Backup 3-Jan-2009 Internet Connection tru	Added Month to Date	105	12,488	UNGaz Version	2.1		Printing Enabled	true	
	Added Year to Date	711	301,647	Last Backup	3-Jan-2009		Internet Connection	true	

Feature Editor page

Welcome	Gazetteer	Meskel Square			
neral Location I	Notes Audio / Visual	Metadata Mappin	g		
eneral Information					
Feature	Meskel Square		Status	Pending 👻	
Feature Type	Square	-	Priority	***	
Admin Division	 ☐ Region - Tigray ▼	Ababa	Feature GUID Feature ID	B80079FA-366D-5C26-9E83-AE80E63DFC1B	
	Akali Kaliti				
	► 🗀 Gulele	•			
ternate Toponyms	F			_	
		Endonyms	20	Exonyms	
		biot Adebabay skel Adebabay	2	Revolutionary Sqare The True Cross Square	
		+	\bigcirc		+

Feature – Location page

Kelcome	Gazetteer	Meskel Square			
eneral Location	Notes Audio / Visual	Metadata Mapping	3		
ocation					
	Forma -			F	-
Lat.	9.03		Coordinate System		
Long.	38.77		UTM Grid		
Valid Coordinates	false		Bounding Box	0	
Map Sheet				0 0	
Elevation (m)	0			0	
	N.				
ieography / Locatio	nal Notes				
	-				

Feature - Note page

	Gazetteer	Meskel Square	
eneral Location	Notes Audio / Visual	Metadata Mapping	
Aiscellaneous Fe	ature Notes		
	It is near the UNECA o	compound	
		102 - MUGUE 2010	
Historical Narrat			
listorical Narrat	ive / notes		
	It got the name 'Abiot	t Adebabay' from the revolution, Abiot->revolution in Amaharic	

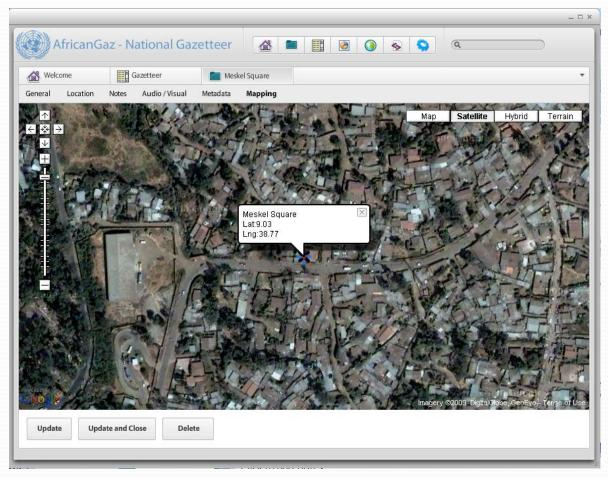
Feature – Audio/Visual

			-	
AfricanGa	az - National Ga	zetteer		
🗥 Welcome	Gazetteer	Mesk	kel Square	Ŧ
General Location	Notes Audio / Visual	Metadata	Mapping	
Images 🔊	,		enter a description or caption here	
Update Updat	te and Close Dele	te		

Feature - Metadata page

Welcome	Gazetteer	Meskel Square	
eneral Location N	Notes Audio / Visual	Metadata Mapping	
Data Source(s)			
	Ethiopian Mapping offic	e	
Vletadata			
Vietadata Created By	yoseph mekasha	Last Edited By	
Created By	yoseph mekasha		
Vleta data Created By Created On	yoseph mekasha	April 2009	
Created By	yoseph mekasha		
Created By	yoseph mekasha	April 2009	
Created By	yoseph mekasha	▲ April 2009 ▶ S M T W T F S 1 2 3 4 5 6 7 8 9 10 11 12 13 14 15 16 17 18	
Created By	yoseph mekasha	 April 2009 ▶ S M T W T F S 1 2 3 4 5 6 7 8 9 10 11 	

Map



Gazetteer

😭 Welcome	Gazetteer			
eatures			Criteria	
Name	Record Status	Туре		
alibela	Pending	Church		
Meskel Square	Pending	Square		
lairobi	Pending	Place Name		

Next Step

Phase I

Automated metadata setup utility

- pre-usage metadata setup facility
- Enable users to set up the system with their metadata

Authentication/Authorization module

- Authentication->Protecting the system
- Authorization ->Provide different level of access
- Authorization -> Enforce working procedure
- Multi-lingual skin



Phase I

Search:

Search by name by geographical location (Lat/Long), by Feature type, By Administrative division ...

Import:

- Batch Importing feature data from XL, XML, and formatted text file ...
- Verification module that would let the user

Export:

Export to XL, XML, formatted text file

Phase II

Map based Record Entry:

Using Google Map – satellite imagery or a better precision source, providing users the option of creating feature records.

Data Synchronization Tool(s)

Extracts member states data in the format that can be imported into the African SDI/UNGEGN DB

Pulls News, metadata setups from African SDI/UNGEGN database to the Member stats'



Phase II

Statistical Reports (Including charts):

- Generating pre-formatted reports on Data Statistics such as number of features per admin division and producing different
- Charts to depict the information clearly and more easily

Way Forward

Complete Development Prepare/setup access points and community site Conduct workshops on Methodology and tool Support and encourage member states to populate DB Integrate African Toponyms/ African SDI ->UNGEGN DB

Develop African toponyms website

Assist African countries to develop/host their own toponym website

Promote/ensure the usage of these DBs

Discussion

Than you.